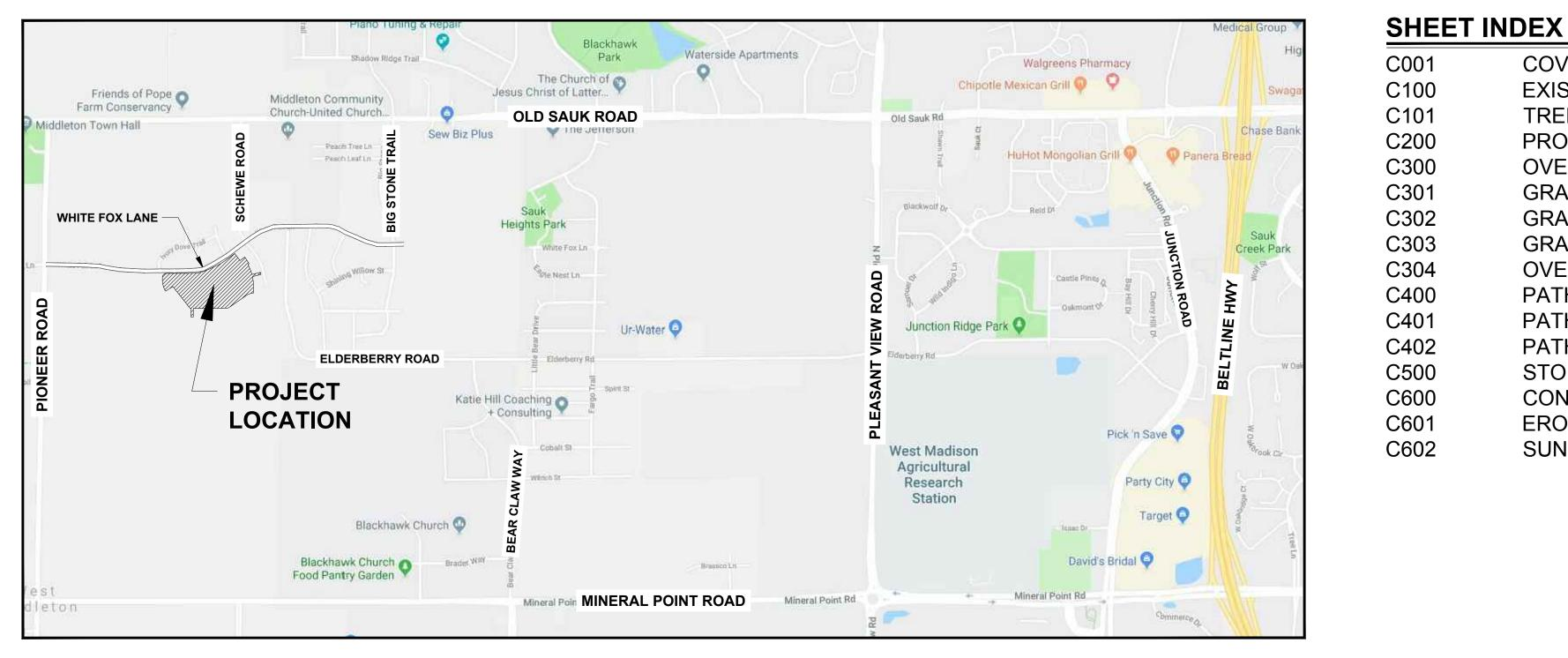
APPENDIX C:

EAGLE TRACE PARK PLANS

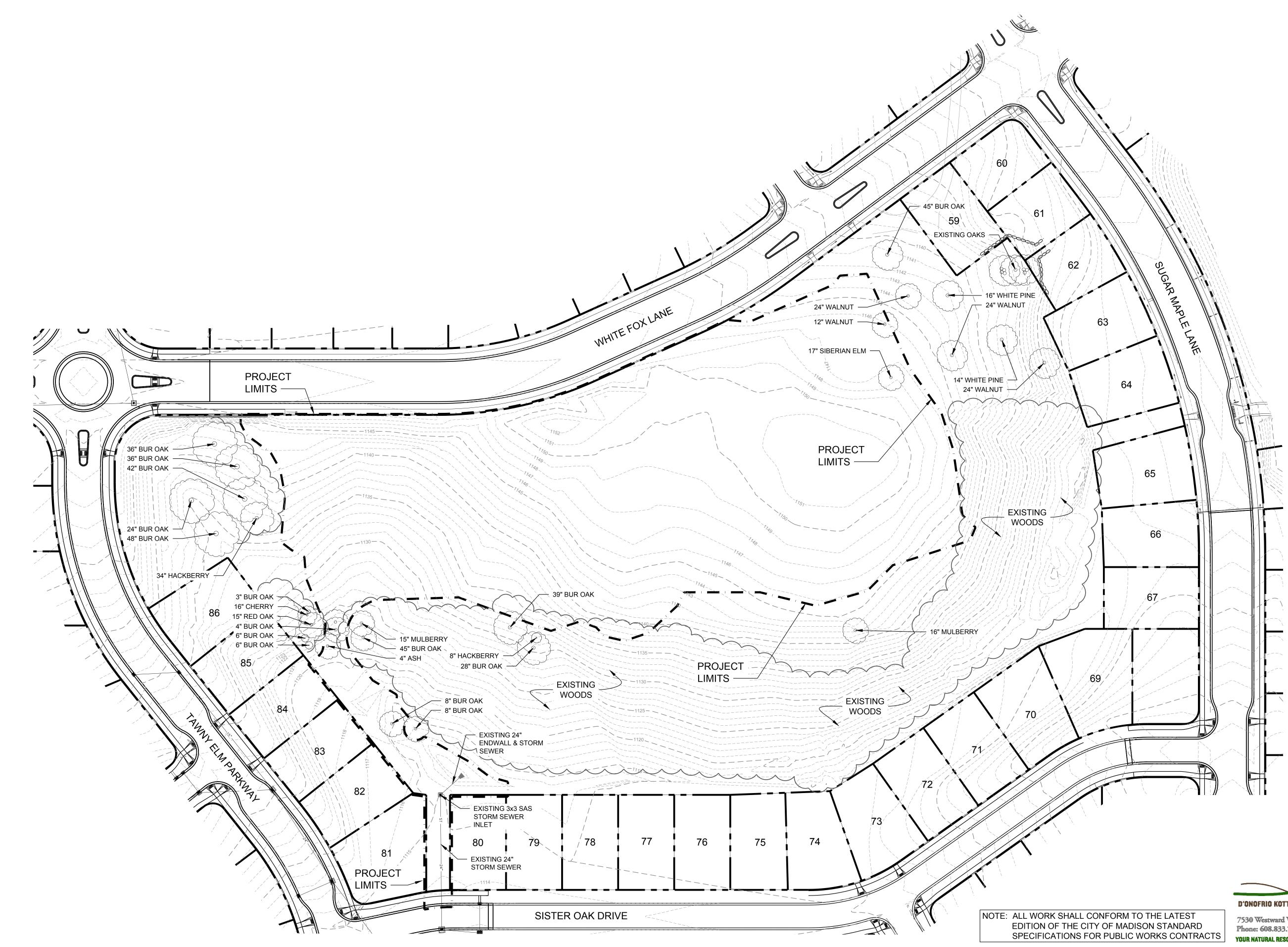
2020 - EAGLE TRACE PARK IMPROVEMENTS EAGLE TRACE NEIGHBORHOOD MADISON, WI



SITE PLAN REVIEW SET

PROJECT LOCATION - NOT TO SCALE

	City of Madison Department of Public Works <i>PARKS DIVISION</i> City-County Building, Suite 104 210 Martin Luther King, Jr. Blvd. PO Box 2987 Madison, WI 53701-2987 Diay MaDISON DARKS
DEX COVER SHEET EXISTING SITE PLAN TREE PROTECTION & REMOVAL PLAN PROPOSED SITE PLAN OVERALL GRADING PLAN GRADING & EROSION CONTROL PLAN GRADING & EROSION CONTROL PLAN GRADING & EROSION CONTROL PLAN GRADING & EROSION CONTROL PLAN OVERALL RESTORATION PLAN PATH PLAN & PROFILE PATH PLAN & PROFILE STORM PLAN & PROFILE STORM PLAN & PROFILE CONSTRUCTION DETAILS & NOTES SUN SHELTER DETAILS	PROJECT: 2020 - EAGLE TRACE PARK IMPROVEMENTS EAGLE TRACE 10321 WHITE FOX LANE MADISON, WI
	Although every effort has been made in preparing these plans and checking them for accuracy, the contractor and subcontractors must check all details and dimensions of their trade and be responsible for the same. ITEM DATE Drawn by: MS 03-04-2020 Approved by: DD 03-04-2020 DOB-04-2020 Approved by: DD 03-04-2020 CONTRACT #: 9424 SHEET TITLE: COVER SHEET
ORM TO THE LATEST F MADISON STANDARD UBLIC WORKS CONTRACTS D'ONOFRIO KOTTKE AND ASSOCIATES, INC. 7530 Westward Way, Madison, WI 53717 Phone: 608.833.7530 • Fax: 608.833.1089 YOUR NATURAL RESOURCE FOR LAND DEVELOPMENT	sheet number:

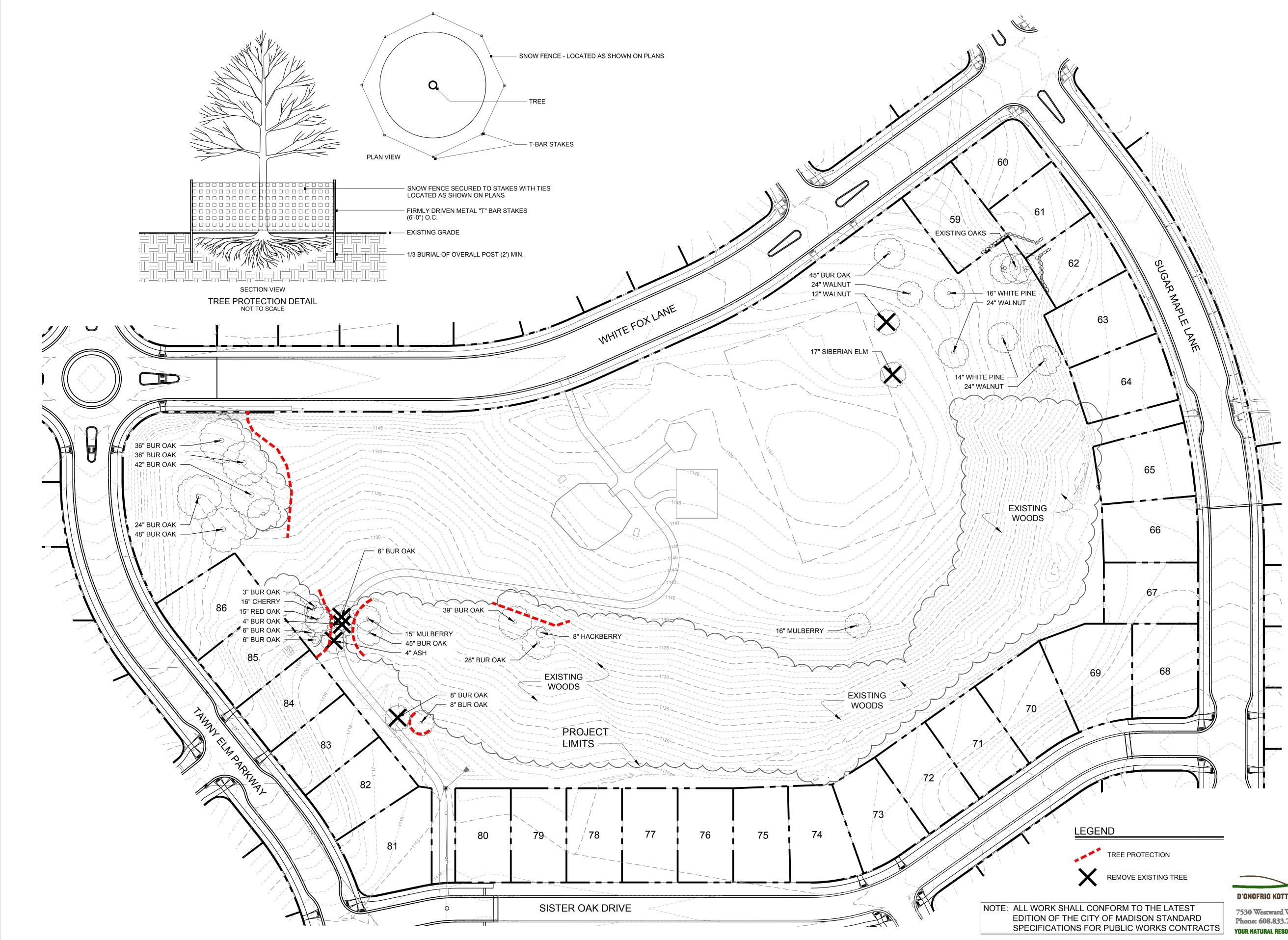


File: U:\User\1905102\Drawings\C100 Existing Site Plan.dwg C100 Plotted: Mar 04, 2020 - 12:04pm

City of Madison Department of Public Works PARKS DIVISION		
<i>City-County Building, Suite 104 210 Martin Luther King, Jr. Blvd. PO Box 2987 Madison, WI 53701-2987</i>		
play MADISON		
N		
Graphical Scale		
0 100' PROJECT:		
2020 - EAGLE TRACE PARK		
IMPROVEMENTS		
EAGLE TRACE PARK		
OUTLOT 3 EAGLE TRACE		
10321 WHITE FOX LANE MADISON, WI		
Although every effort has been made in preparing these plans and checking them for accuracy, the contractor and subcontractors must check all details and dimensions of their trade and be responsible for the same.		
ITEM DATE Drawn by: MS 03-04-2020 Approved by: DD 03-04-2020		
CONTRACT #: <i>9424</i>		
SHEET TITLE: EXISTING SITE PLAN		
SHEET NUMBER:		
<i>C100</i>		

D'ONOFRIO KOTTKE AND ASSOCIATES, INC.

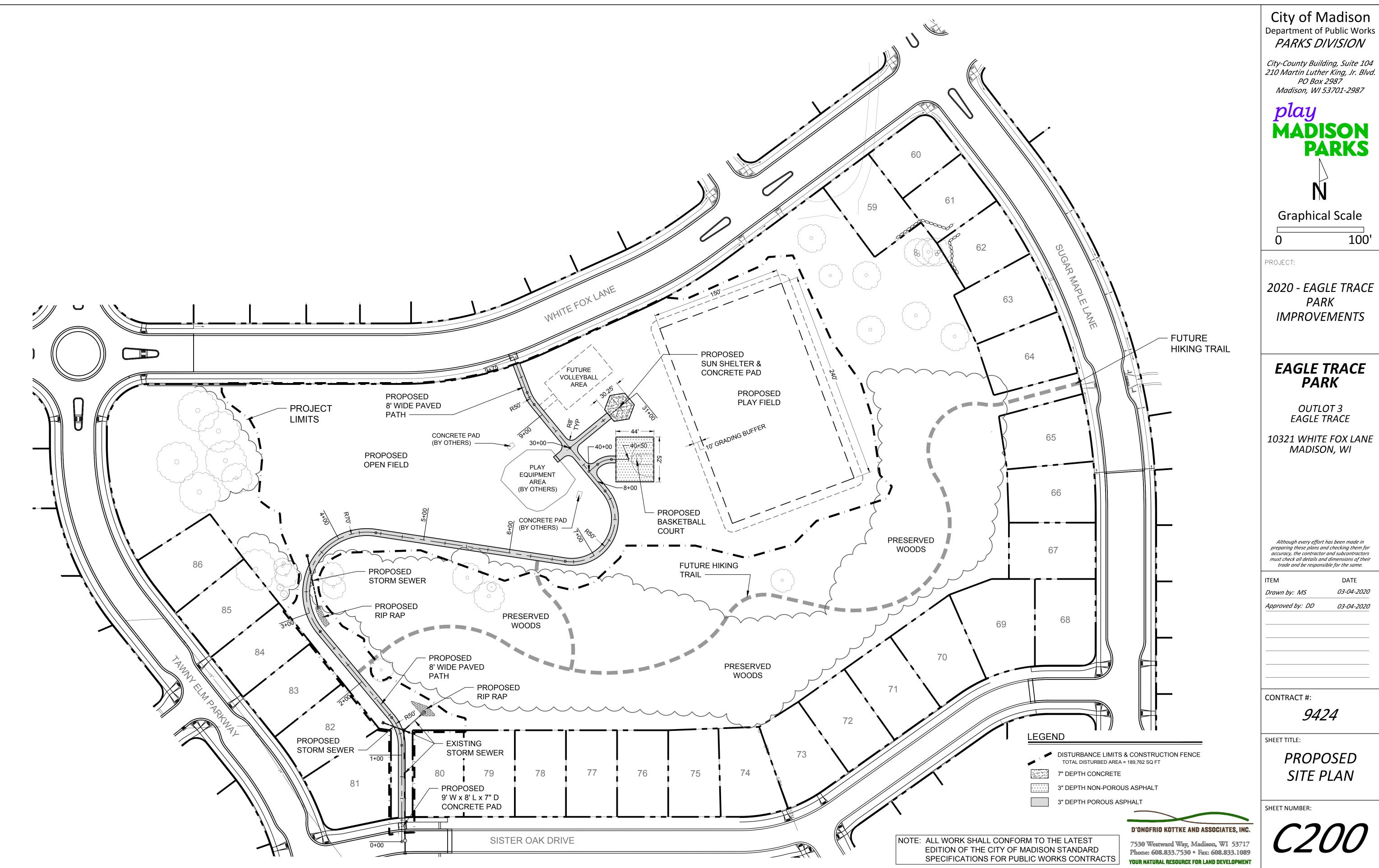
7530 Westward Way, Madison, WI 53717 Phone: 608.833.7530 • Fax: 608.833.1089 YOUR NATURAL RESOURCE FOR LAND DEVELOPMENT



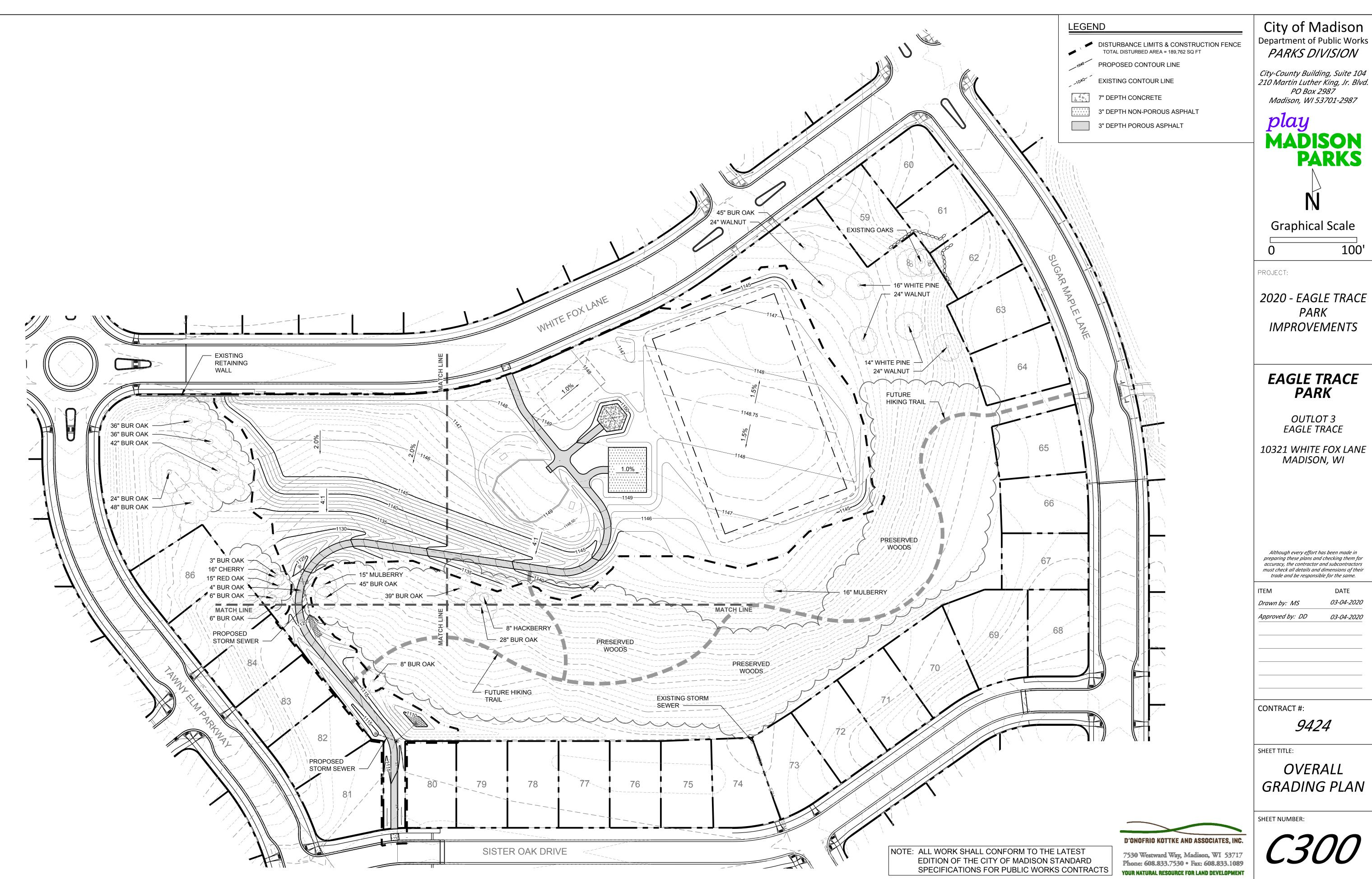
D'ONOFRIO KOTTKE AND ASSOCIATES, INC.

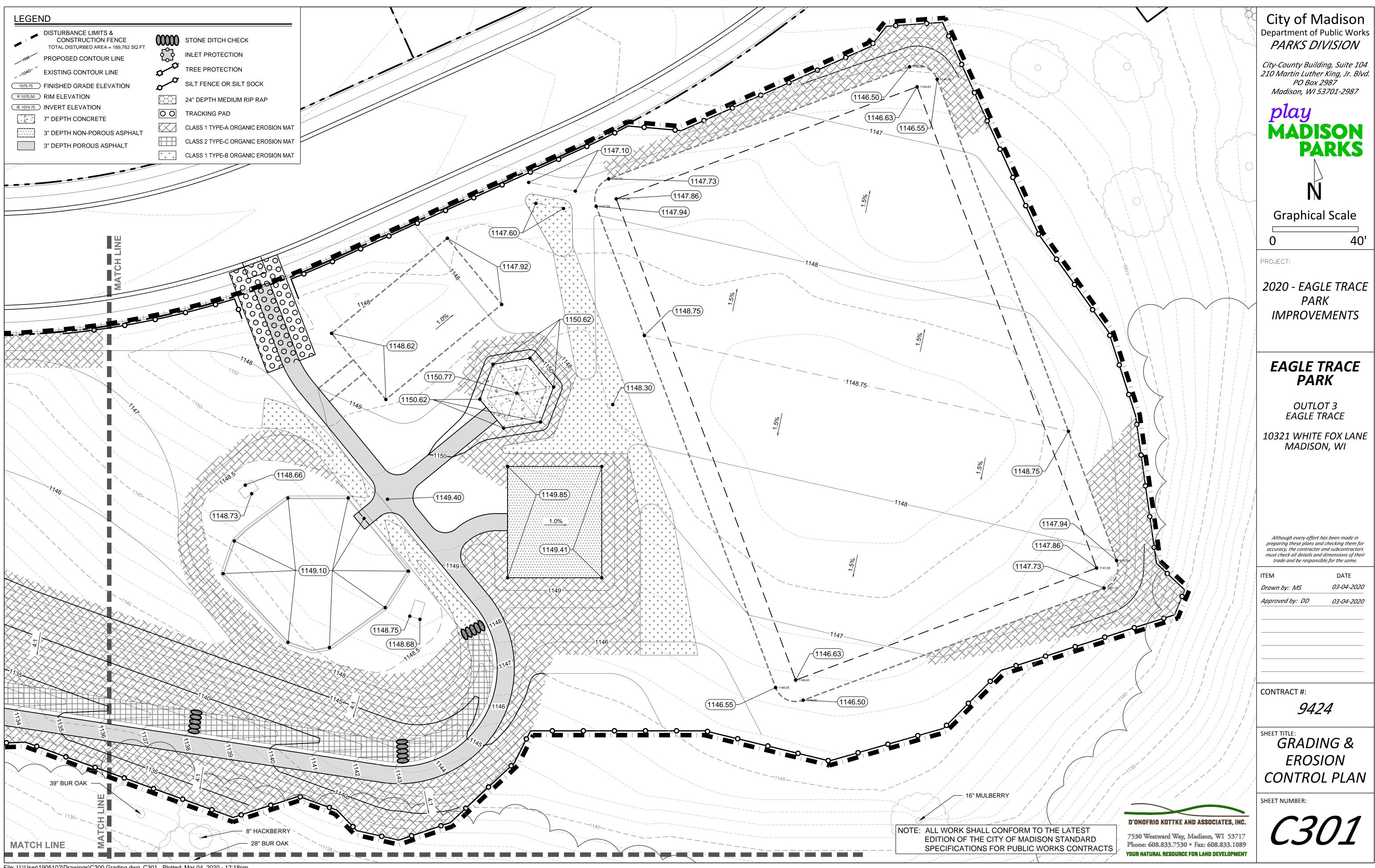
7530 Westward Way, Madison, WI 53717 Phone: 608.833.7530 • Fax: 608.833.1089 YOUR NATURAL RESOURCE FOR LAND DEVELOPMENT

City of Madison Department of Public Works PARKS DIVISION		
<i>City-County Building, Suite 104 210 Martin Luther King, Jr. Blvd. PO Box 2987 Madison, WI 53701-2987</i>		
play MADISON		
PARKS		
IN Graphical Scale		
0 100'		
PROJECT:		
2020 - EAGLE TRACE		
PARK IMPROVEMENTS		
EAGLE TRACE PARK		
OUTLOT 3 EAGLE TRACE		
10321 WHITE FOX LANE MADISON, WI		
Although every effort has been made in preparing these plans and checking them for accuracy, the contractor and subcontractors must check all details and dimensions of their trada and he researchile for the come		
trade and be responsible for the same.ITEMDATEDrawn by:MS03-04-2020		
Drawn by: N/S 03-04-2020 Approved by: DD 03-04-2020		
CONTRACT #: <i>9424</i>		
SHEET TITLE:		
TREE PROTECTION & REMOVAL PLAN		
SHEET NUMBER:		
<i>C101</i>		



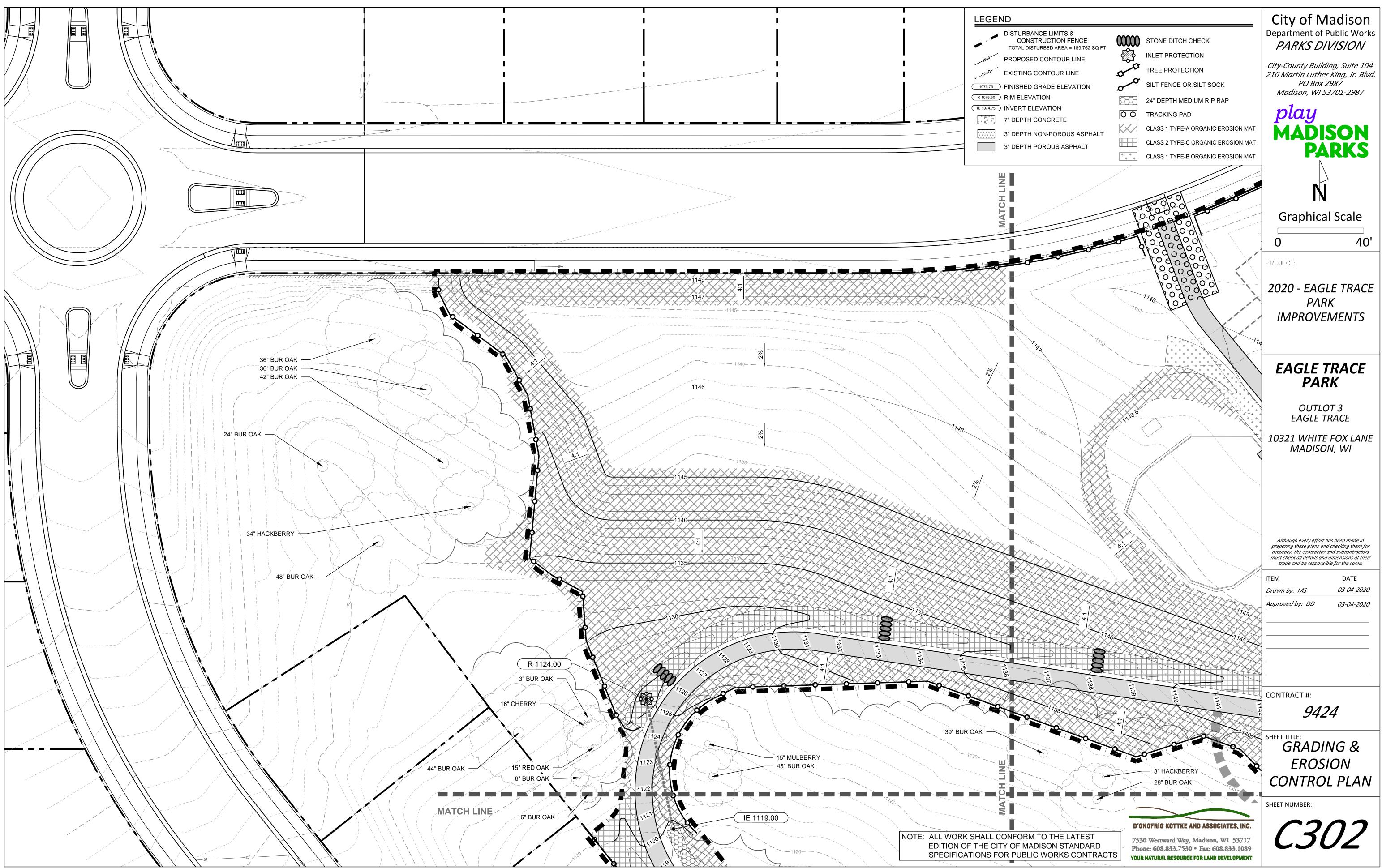
IURAL RESOURCE FOR LAND DEVELOPMENT



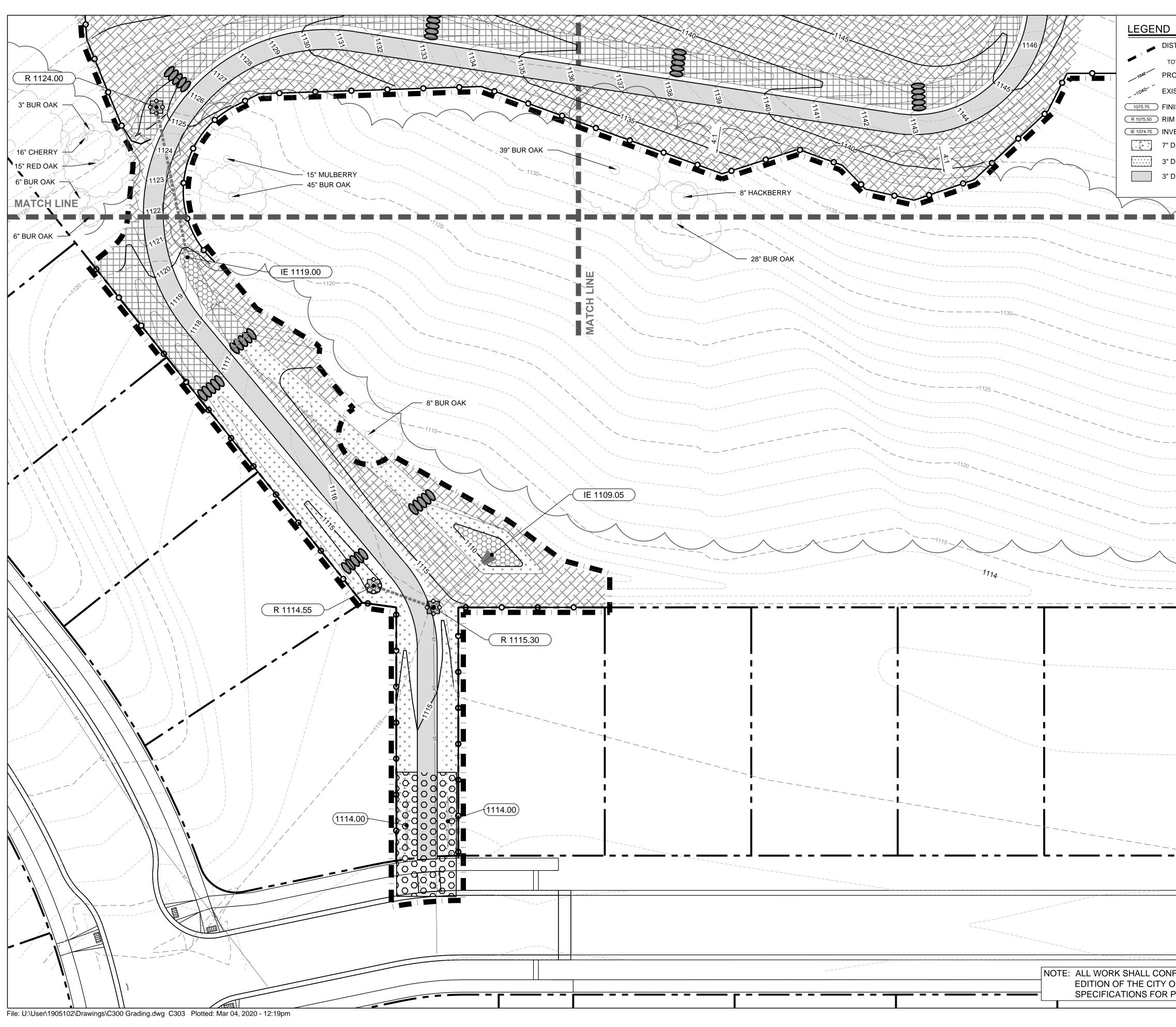


File: U:\User\1905102\Drawings\C300 Grading.dwg C301 Plotted: Mar 04, 2020 - 12:18pm

MATCH LINE



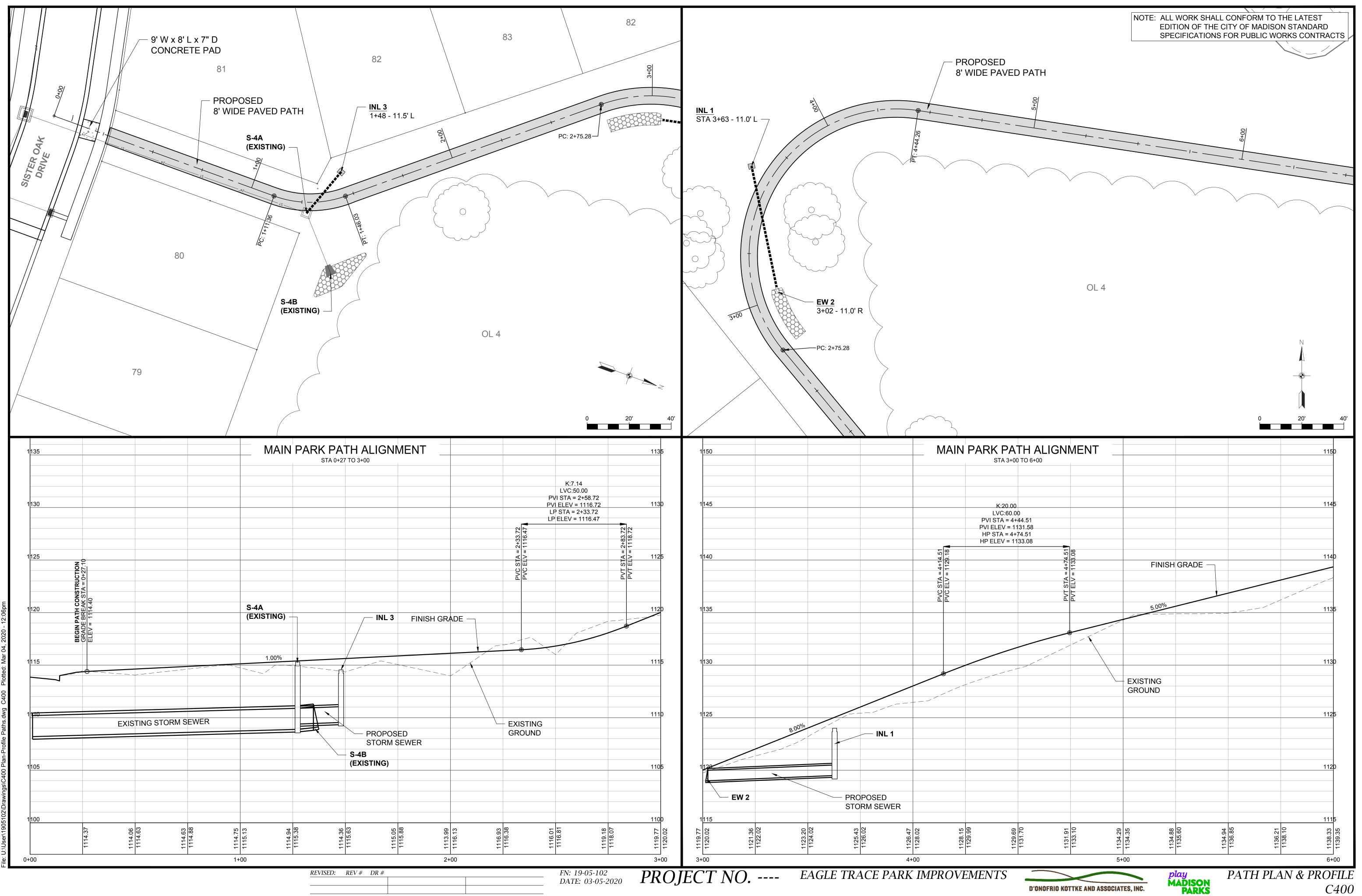
File: U:\User\1905102\Drawings\C300 Grading.dwg C302 Plotted: Mar 04, 2020 - 12:19pm



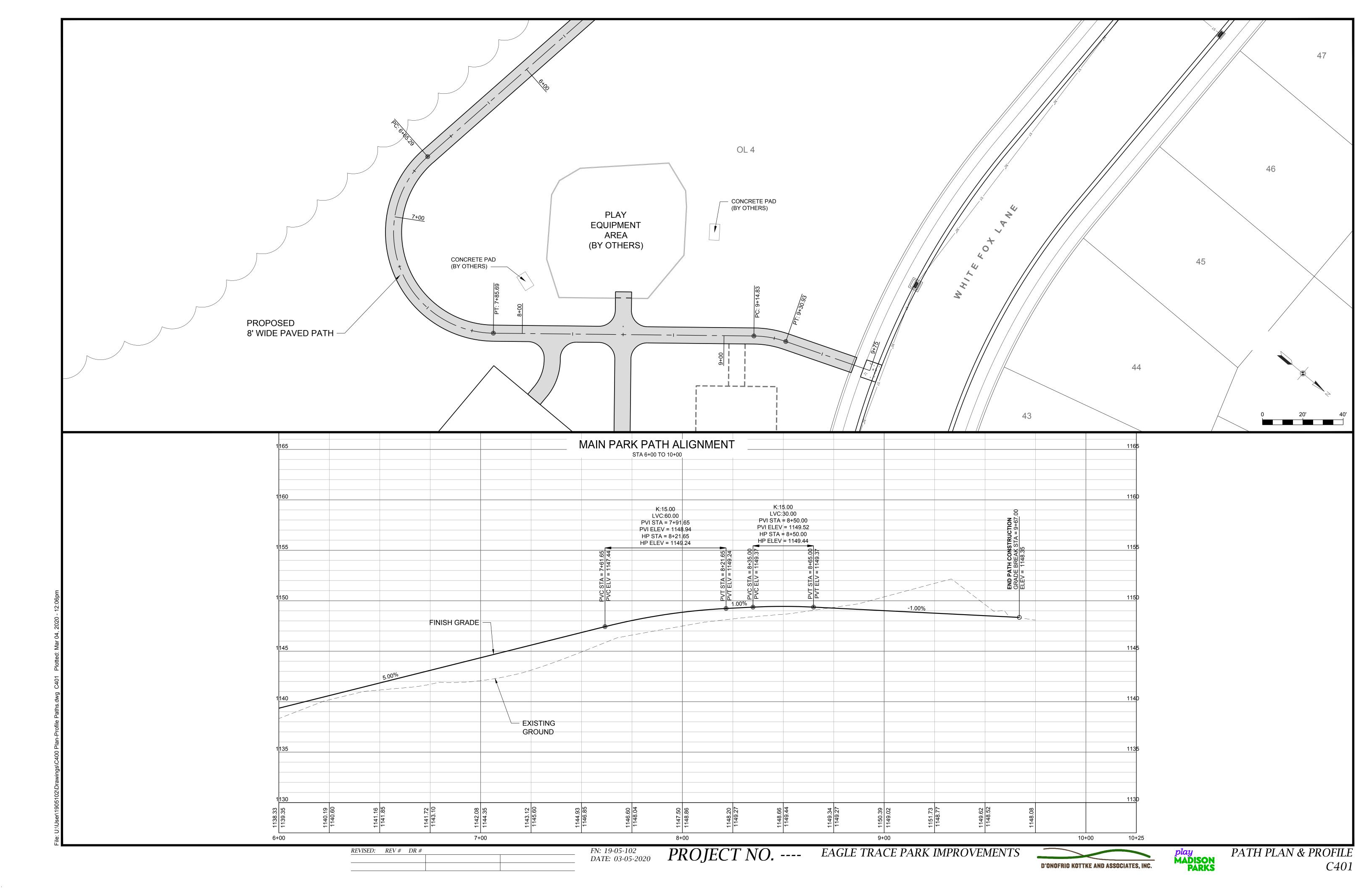
		City of Madison
STURBANCE LIMITS & CONSTRUCTION FENCE OTAL DISTURBED AREA = 189,762 SQ FT	STONE DITCH CHECK	Department of Public Works PARKS DIVISION
ROPOSED CONTOUR LINE	INLET PROTECTION	
(ISTING CONTOUR LINE	TREE PROTECTION	<i>City-County Building, Suite 104 210 Martin Luther King, Jr. Blvd.</i>
NISHED GRADE ELEVATION	SILT FENCE OR SILT SOCK	PO Box 2987 Madison, WI 53701-2987
	24" DEPTH MEDIUM RIP RAP	
VERT ELEVATION DEPTH CONCRETE	O O TRACKING PAD	play
DEPTH NON-POROUS ASPHALT	CLASS 1 TYPE-A ORGANIC EROSION MAT	MADISON
DEPTH POROUS ASPHALT	CLASS 2 TYPE-C ORGANIC EROSION MAT	DADVC
	* * * CLASS 1 TYPE-B ORGANIC EROSION MAT	PARKS
	MATCH LINE	NI
		IN
		Graphical Scale
		0 40'
	· · · · · · · · · · · · · · · · · · ·	PROJECT:
		PROJECT.
		2020 - EAGLE TRACE
		PARK
~		IMPROVEMENTS
		EAGLE TRACE
		PARK
		FANN
		OUTLOT 3
		EAGLE TRACE
		10321 WHITE FOX LANE
		MADISON, WI
•		
1 1 15		
		Although every effort has been made in
		preparing these plans and checking them for accuracy, the contractor and subcontractors must check all details and dimensions of their
·		trade and be responsible for the same.
		ITEM DATE
		Drawn by: MS 03-04-2020
		Approved by: DD 03-04-2020
I.		
	·	CONTRACT #:
		9424
		SHEET TITLE: GRADING &
		EROSION
		CONTROL PLAN
		SHEET NUMBER:
IFORM TO THE LATEST	D'ONOFRIO KOTTKE AND ASSOCIATES, INC.	<i>C303</i>
OF MADISON STANDARD	- 7530 Westward Way, Madison, WI 53717 Phone: 608.833.7530 • Fax: 608.833.1089	
PUBLIC WORKS CONTRACT	S YOUR NATURAL RESOURCE FOR LAND DEVELOPMENT	

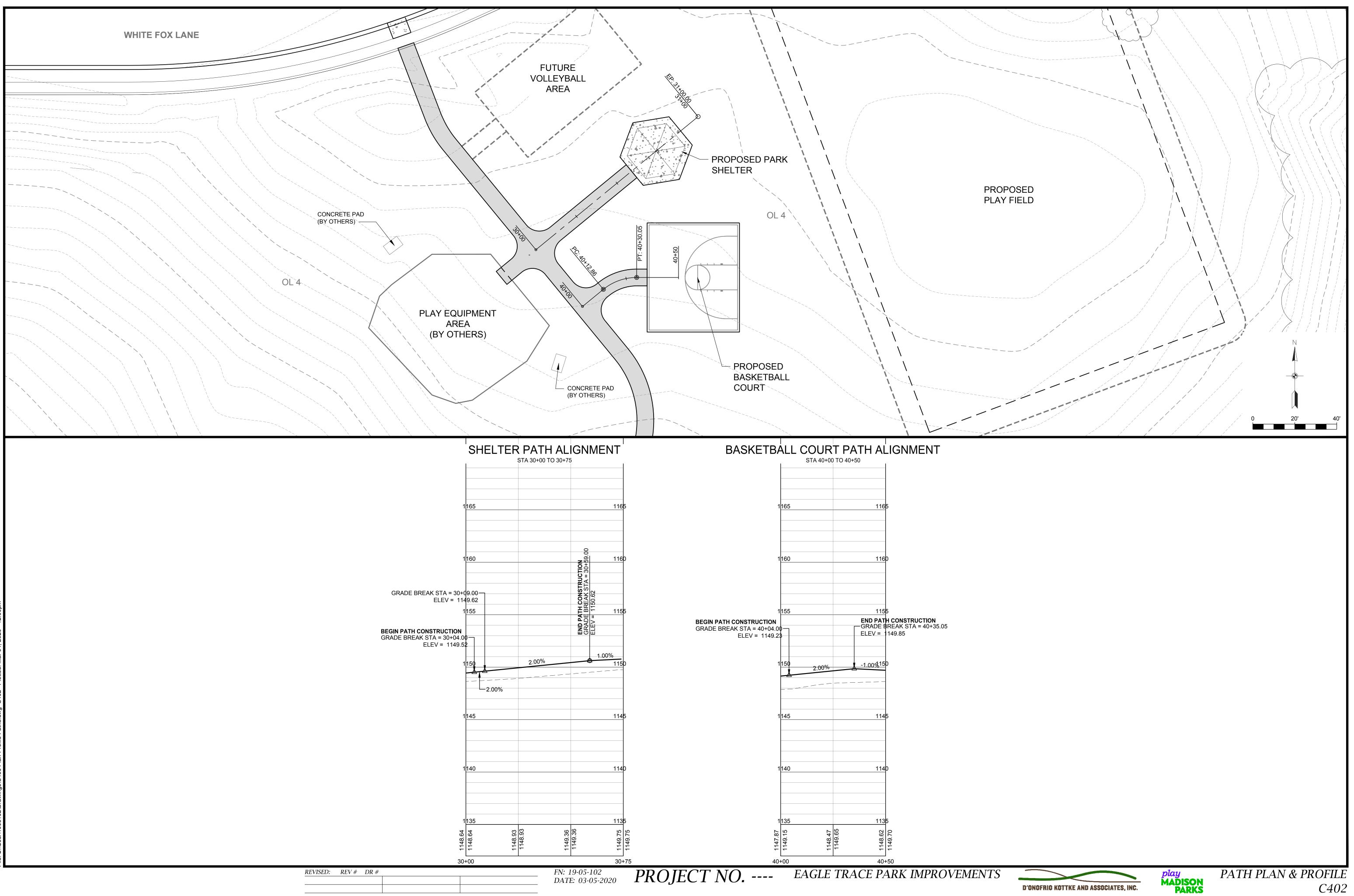


File: U:\User\1905102\Drawings\C300 Grading.dwg C304 Plotted: Mar 04, 2020 - 12:06pm

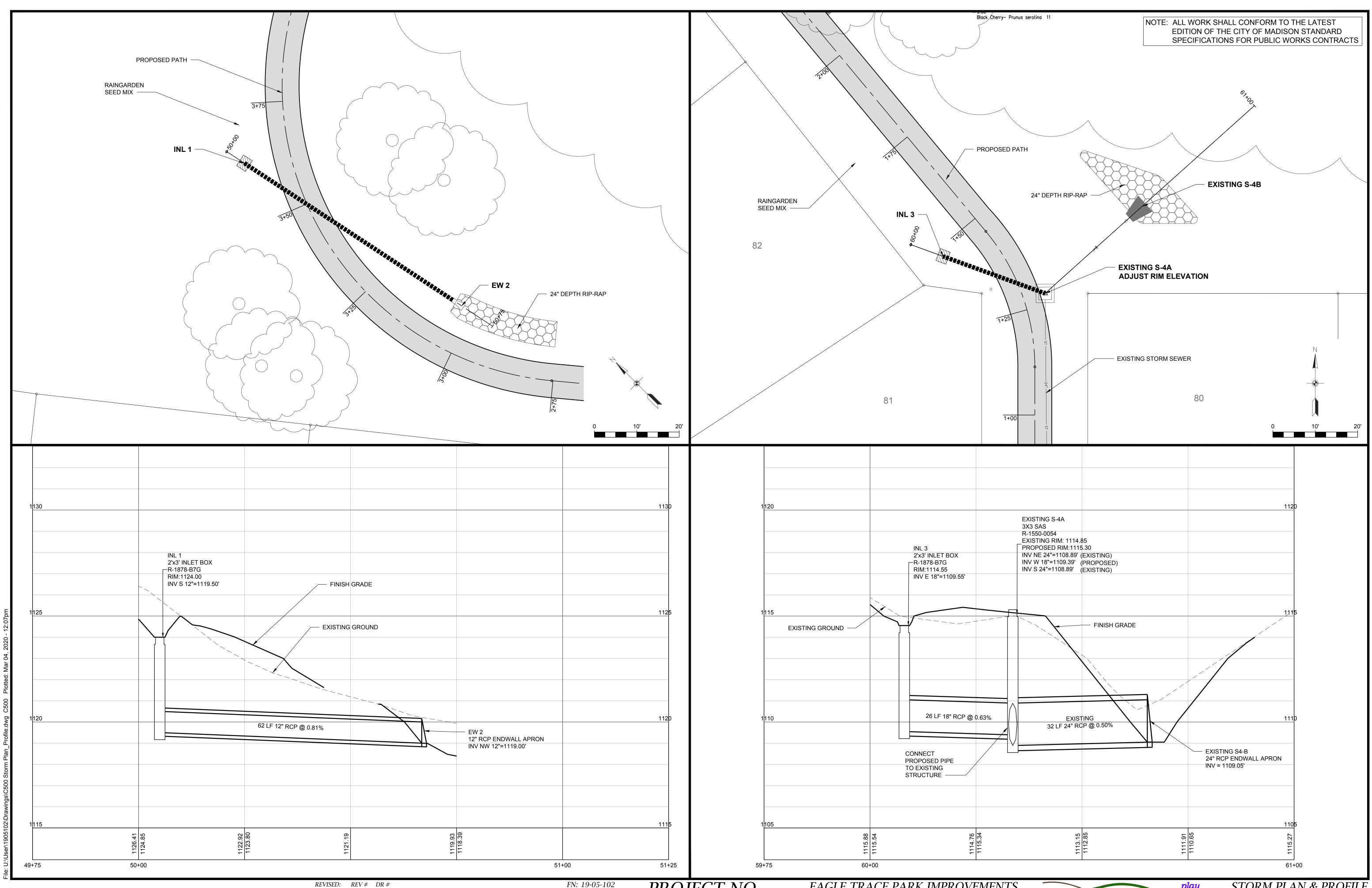


D'ONOFRIO KOTTKE AND ASSOCIATES, INC.







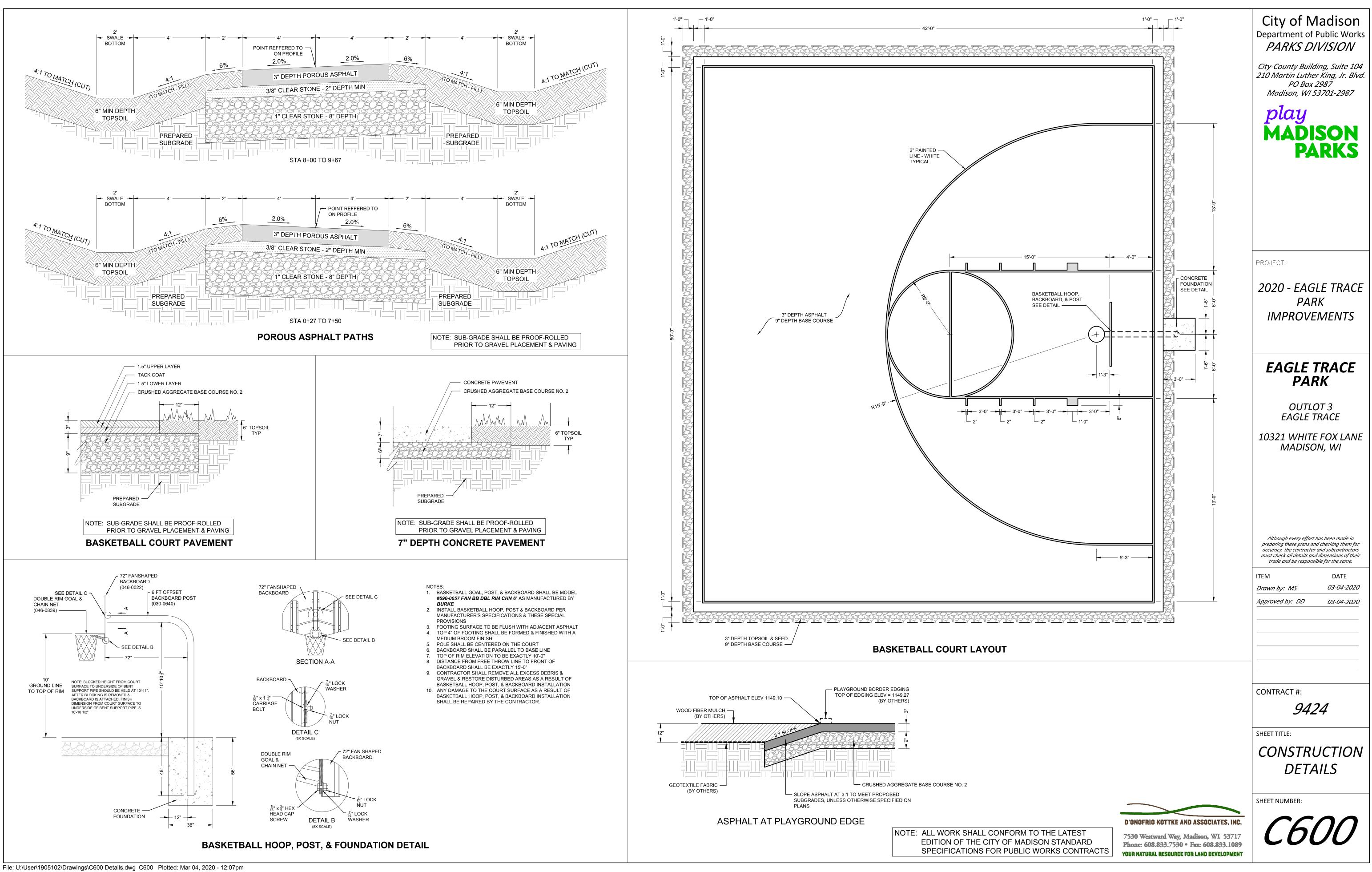


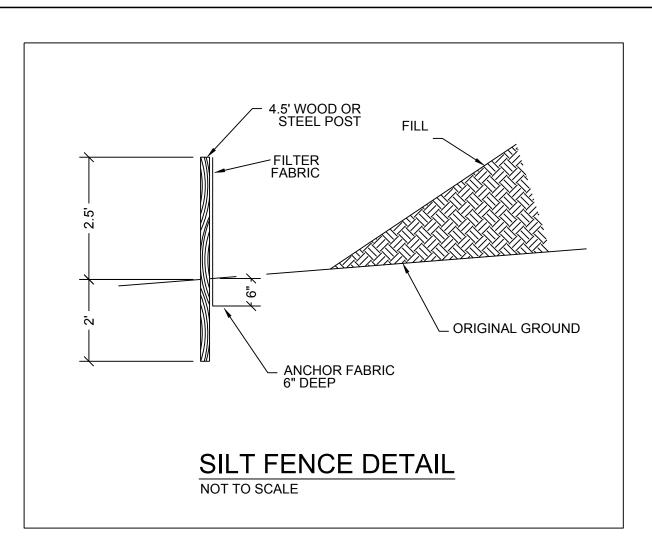
FN: 19-05-102 DATE: 03-05-2020

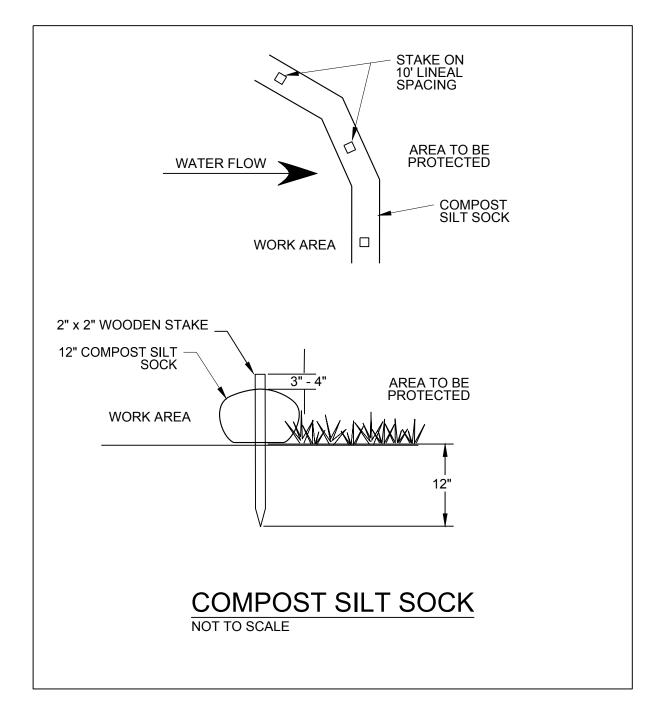
PROJECT NO. ----

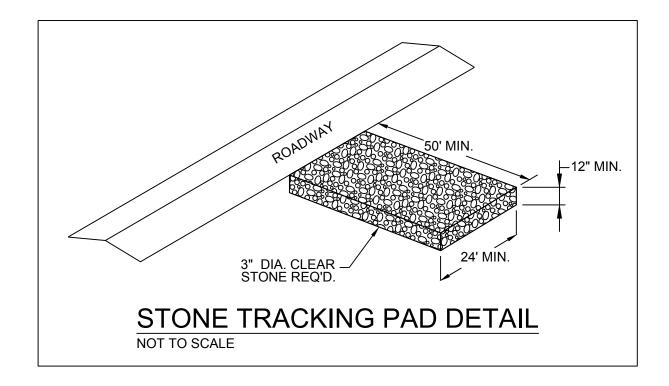
EAGLE TRACE PARK IMPROVEMENTS

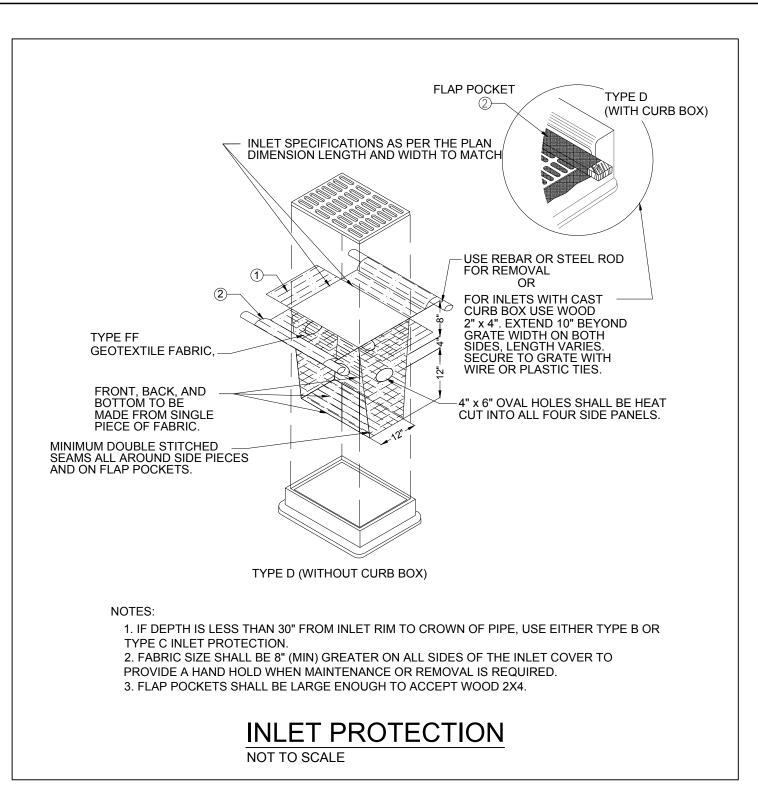


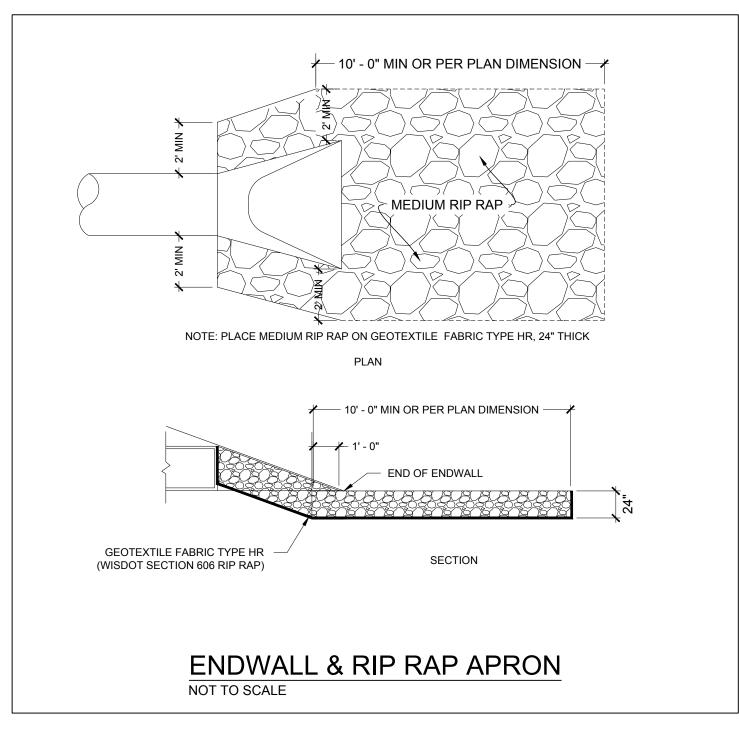












NOTES

- SPECIFICATIONS.
- CONSTRUCTION ACTIVITIES.
- TO BE IN WORKING ORDER AT THE END OF EACH WORK DAY.
- DAMAGE OBSERVED DURING THE INSPECTION.

- 10. CUT AND FILL SLOPES SHALL BE NO GREATER THAN 3:1
- WITH CLASS 1 TYPE B ORGANIC EROSION MATTING
- WITH CLASS 2 TYPE C ORGANIC EROSION MATTING
- METHODS.
- LOCAL AND STATE REGULATIONS.

- MULCH.
- MADISON STANDARD SPECIFICATIONS.
- 20. FERTILIZER SHALL BE PLACED PER A SOIL TEST.
- **TECHNICAL STANDARD 1061.**
- MADISON

1. INSTALL PERIMETER EROSION CONTROL MEASURES PRIOR TO ANY SITE WORK, INCLUDING GRADING OR DISTURBANCE OF EXISTING SURFACE MATERIALS AS SHOWN ON PLAN.

2. EROSION CONTROL MEASURES SHALL BE INSTALLED PER THE CITY OF MADISON STANDARD

3. EROSION CONTROL IS THE RESPONSIBILITY OF THE GENERAL CONTRACTOR.

4. EROSION CONTROL MEASURES AS SHOWN ON THE APPROVED PLAN SHALL BE CONSIDERED MINIMUM PRECAUTIONS THAT WILL BE ALLOWED. THE CONTRACTOR SHALL BE RESPONSIBLE FOR RECOGNIZING AND CORRECTING EROSION PROBLEMS THAT ARE A RESULT OF

INSPECTIONS, REPORTING AND MAINTENANCE OF ALL EROSION CONTROL MEASURES SHALL BE PER THE CITY OF MADISON REQUIREMENTS (ONCE PER WEEK MINIMUM) TO ENSURE PROPER FUNCTION OF EROSION CONTROLS AT ALL TIMES. EROSION CONTROL MEASURES ARE

6. INSPECT EROSION CONTROL MEASURES AFTER EACH 1/2" OR GREATER RAINFALL. REPAIR ANY

7. NO SITE GRADING OUTSIDE OF THE LIMITS OF DISTURBANCE OR DOWNSTREAM OF SILT FENCE.

8. EROSION CONTROL MEASURES SHALL BE REMOVED ONLY AFTER SITE CONSTRUCTION IS COMPLETE WITH ALL SOIL SURFACES HAVING AN ESTABLISHED VEGETATIVE COVER

9. INSTALL INLET PROTECTION IN ALL STORM SEWER INLETS AND CATCH BASINS THAT MAY RECEIVE RUNOFF FROM DISTURBED AREAS. CITY OF MADISON TYPE D

11. SLOPES EXCEEDING 6:1 SHALL BE STABILIZED WITH CLASS I. TYPE A EROSION MATTING

12. ALL DRAINAGE SWALES WITH SLOPES UNDER 5% ALONG THE CHANNEL SHALL BE STABILIZED

13. ALL DRAINAGE SWALES WITH SLOPES 5% & ABOVE ALONG THE CHANNEL SHALL BE STABILIZED

14. ALL INCIDENTAL MUD TRACKING OFF-SITE ONTO ADJACENT PUBLIC THOROUGHFARES SHALL BE CLEANED UP AND REMOVED BY THE END OF EACH WORKING DAY USING PROPER DISPOSAL

15. PREVENT EXCESSIVE DUST FROM LEAVING THE CONSTRUCTION SITE IN ACCORDANCE WITH

16. INSTALL EROSION CONTROLS ON THE DOWNSTREAM SIDE OF STOCKPILES.

17. STONE DITCH CHECKS SHALL BE PLACED AS SHOWN WHEN THE SUBGRADE IS ESTABLISHED. CHECKS SHALL BE BUILT PER DETAIL PROVIDED & MAINTAINED THROUGH STABILIZATION. NUMBER & LOCATION OF CHECKS SHOWN ON PLANS IS MINIMUM REQUIRED. FIELD CONDITIONS MAY WARRANT ADDITIONAL VELOCITY CHECKS AS REQUIRED BY CITY INSPECTOR OR ENGINEER. REMOVE VELOCITY CHECKS PRIOR TO FINISH GRADING & SEEDING.

18. ALL DISTURBED AREAS SHALL RECEIVE A MINIMUM OF 6" OF TOPSOIL, FERTILIZER, SEED AND

19. SEED MIXTURES SHALL BE PROVIDED AND INSTALLED IN ACCORDANCE WITH THE CITY OF

21. DEWATERING, IF APPLICABLE, SHALL BE CONDUCTED PER WDNR STORM WATER MANAGEMENT

22. ADDITIONAL EROSION CONTROL MEASURES AS REQUESTED BY THE DNR, CITY'S ENGINEER OR THE OWNERS REPRESENTATIVE SHALL BE INSTALLED WITHIN 24 HRS.

23. ANY CHANGES TO THIS EROSION CONTROL PLAN MUST BE APPROVED BY THE CITY OF

City of Madison
Department of Public Works
PARKS DIVISION

City-County Building, Suite 104 210 Martin Luther King, Jr. Blvd. PO Box 2987 Madison, WI 53701-2987



PROJECT:

2020 - EAGLE TRACE PARK IMPROVEMENTS



OUTLOT 3 EAGLE TRACE

10321 WHITE FOX LANE MADISON, WI

Although every effort has been made in preparing these plans and checking them for accuracy, the contractor and subcontractors must check all details and dimensions of their trade and be responsible for the same.

ITEM DATE 03-04-2020 Drawn by: MS Approved by: DD 03-04-2020

CONTRACT #:

9424

SHEET TITLE:

EROSION CONTROL DETAILS & NOTES

SHEET NUMBER:



D'ONOFRIO KOTTKE AND ASSOCIATES, INC.

7530 Westward Way, Madison, WI 53717 Phone: 608.833.7530 • Fax: 608.833.1089 YOUR NATURAL RESOURCE FOR LAND DEVELOPMENT

SPECIFICATIONS FOR PUBLIC WORKS CONTRACTS

